

Staff Report to the Zoning Administrator

Application Number: 05-0598

Agenda Date: March 16,2007

Agenda Item#: 0.3 Time: after 8:30 a.m. Continued from 2/16/07

Applicant: Marie Sanchez Owner: John Sanchez Jr **APN: 051-161-05**

Project Description: Proposal to demolish **an** existing garage and construct a new garage with a second unit on the second floor.

Location: Property located on the south side of College Drive, about 600 feet east from East Lake Avenue, at 48 College Drive in Watsonville.

Supervisorial District: Fourth District (District Supervisor: Campos)

Permits Required: Residential Development Permit to exceed the one story, 17-footheight limitation within the Urban Services Line, and an Agricultural Buffer Determination.

Staff Recommendation:

- Certification that the proposal is exempt from further Environmental Review under the California Environmental Quality Act.
- Approval of Application 05-0598, based on the attached findings and conditions.

Exhibits

A. Project plans D. Categorical Exemption (CEQA

B. Findings determination)

C. Conditions E. APAC Staff report & Minutes

Parcel Information

Parcel Size: 14,070 square feet

Existing Land Use - Parcel: Residential

Existing Land Use - Surrounding: Residential, Commercial Agriculture

Project Access: College Road Planning Area: Pajaro Valley

Land Use Designation: R-UL (Residential-Urban low)

Zone District: R-1-IO-GH (Single-family Residential/10,000 sq ft min

lot)

Application #: 05-0598 APN: 051-161-05 Owner: John Sanchez Jr

Coastal Zone: __ Inside X Outside

Environmental Information

Geologic Hazards: Mapped floodplain, see GHA Exhibit H of APAC report

Soils: Baywood loamy sand
Fire Hazard: Not a mapped constraint
Slopes: 0 - 2 percent slopes

Env. Sen. Habitat: Mapped biotic/no physical evidence on site

Grading: No grading proposed

Tree Removal: No trees proposed to be removed

Scenic: Not a mapped resource Drainage: Existing drainage adequate

Archeology: Not mapped/no physical evidence on site

Services Information

Urban/Rural Services Line: _X_ Inside __ Outside

Water Supply: City of Watsonville

Sewage Disposal: Salsipuedes Sanitation District Fire District: Pajaro Valley Fire Service Area

Drainage District: Zone 7 Flood Control/Water Conservation District

History

The existing single-family residence was constructed on the site in 1947. Building Permit 11343 received final inspection clearance for **an** addition to the dining room and kitchen on 4-17-1963. This application has been made to resolve a Code Violation by deleting a second kitchen and providing interior access and recording a Declaration **of** Restriction **to** maintain the main dwelling **as** a single-family dwelling. As the site lies within the floodplain of Salsipuedes Creek, a Geologic Hazards Assessment and Geotechnical Investigation were completed for the project (Exhibits H &I, APAC **staff** report). **An** Agricultural Buffer Determination was made by the County Agricultural Policy Advisory Commission on January 18,2007 (Exhibit E).

Project Setting

The rear property line of the 14,070 square foot parcel is located approximately 100 feet from Salsipuedes Creek. The general topography of the site and surrounding area is flat (**0-2** percent slopes) and considered **to** be within the floodplain **of** Salsipuedes Creek. A manmadelevee is located on the **south** bank of the creek. The immediate neighborhood **off** College Road is predominantly single-family residential, with areas of Commercial Agriculture and school sports fields in the vicinity.

Zoning & General Plan Consistency

The subject property is a 14,070 square foot lot, located in the R-1-IO-GH (Single-family Residential, GeoHazard/10,000 sq ftmin lot) zone district, adesignation that allows residential uses.

Application #: 05-0598 APN: 051-161-05 Owner: John Sanchez Jr

The proposed second unit is an allowed use within the zone district. The proposal is consistent with development regulations of the zone district as per County Code Section 13.10.323 including setbacks, lot coverage, floor area ratio and building height (Exhibit A). The project is required to be elevated to at least 65 feet above mean sea level. **An** Elevation/Flood proofing Certificate prepared by a state-registered engineer or licensed architect is required prior to final building inspection **as** per County Code Section 16.10 (GH, Exhibit H of APAC **staff** Report). Agricultural Buffer setbacks of 152 feet from APN 051-191-02 and 65 feet from APN 051-501-18 are required as per County Code Section 16.50.095 (Exhibit E).

The project is consistent with the site's (R-UL) Residential-Urban Low General Plan designation in that one single-family dwelling of 2,705 square feet with a detached garage of 864 square feet and second unit above of 499 square feet habitable space with 148 square feet of storage on the 14,070 square foot lot meets both density and use standards. The proposal is consistent with General Plan Policy 8.4.2, Retaining Existing Housing, in that maintenance and repair of existing residential structures is encouraged when found not to be detrimental to the surrounding neighborhood and consistent with neighborhood character.

Environmental Review

Environmental review has not been required for the proposed project per the requirements of the California Environmental Quality Act (CEQA) as the project qualifies for a Categorical Exemption as per Section 15303, New construction of Small Structures.

Conclusion

As proposed and conditioned, the project is consistent with all applicable codes and policies of the Zoning Ordinance and General Plan/LCP. Please see Exhibit "B" ("Findings") for a complete listing of findings and evidence related to the above discussion.

Staff Recommendation

- Certification that the proposal is exempt from further Environmental Review under the California Environmental Quality Act.
- APPROVAL of Application Number 05-0598, based on the attached findings and conditions.

Supplementary reports and information referred to in this report are on file and available for viewing at the Santa Cruz County Planning Department, and are hereby made a part of the administrative record for the proposed project.

The County Code and General Plan, as well as hearing agendas and additional information are available online at: www.co.santa-cruz.ca.us

Report Prepared By: Joan Van der Hoeven, Santa Cruz County Planning Department

701 Ocean Street, 4th Floor Santa Cruz CA 95060

Phone Number: (831) 454-5174, E-mail: pln140@co.santa-cruz.ca.us

Development Permit Findings

1. That the proposed location of the project and the conditions under which it would be operated or maintained will not be detrimental to the health, safety, or welfare of persons residing or working in the neighborhood or the general public, and will not result in inefficient or wasteful use of energy, and will not be materially injurious to properties or improvements in the vicinity.

This finding can be made, in that the project is located in an area designated for residential uses and is not encumbered by physical constraints to development. Construction will comply with prevailing building technology, the Uniform Building Code, and the County Building ordinance to insure the optimum in safety and the conservation of energy and resources. The proposed second unit will not deprive adjacent properties or the neighborhood of light, air, or open space, in that the structure meets all current setbacks that ensure access to light, air, and open space in the neighborhood.

2. That the proposed location of the project and the conditions under which it would be operated or maintained will be consistent with all pertinent County ordinances and the purpose of the zone district in which the site is located.

This finding can be made, in that the proposed location of the garagdsecond unit and the conditions under which it would be operated or maintained will be consistent with all pertinent County ordinances and the purpose of the R-1-10-GH (Single-familyResidential/10,000 sq ft min lot) zone district in that the primary use of the property remains one single-family dwelling and second unit that meet all current site standards for the zone district. An existing non-conforming detached garage is to be removed from the site.

3. That the proposed use is consistent with all elements of the County General Plan and with any specific plan which has been adopted for the area.

This finding can be made, in that the proposed residential use is consistent with the use and density requirements specified for the Residential-Urban low (R-UL) land use designation in the County General Plan.

The proposed garage with second unit and storage above will not adversely impact the light, solar opportunities, air, and/or open space available to other structures or properties, and meets all current site and development standards for the zone district as specified in Policy 8.1.3 (Residential Site and Development Standards Ordinance), in that the second unit will not adversely shade adjacent properties, and will meet current setbacks for the zone district that ensure access to light, air, and open space in the neighborhood.

The proposed second unit will not be improperly proportioned to the parcel size or the character of the neighborhood as specified in General Plan Policy 8.6.1 (Maintaining a Relationship Between Structure and Parcel Sizes), in that the proposed second unit will comply with the site standards for the R-1-10-GH zone district (including setbacks, lot coverage, floor area ratio, height, and number of stones) and will result in a structure consistent with a design that could be approved on any similarly sized lot in the vicinity.

Application#: 05-0598 APN: 051-161-05 Owner: John Sanchez Jr

A specific plan has not been adopted for this portion of the County.

4. That the proposed use will not overload utilities and will not generate more than the acceptable level of traffic on the streets in the vicinity.

This finding can be made, in that the proposed garage with second unit above is to be constructed on an existing developed lot. The expected level of traffic generated by the proposed project is anticipated to be only one peak trip per day (1 peak trip per dwelling unit), such an increase will not adversely impact existing roads and intersections in the surrounding area.

5. That the proposed project will complement and harmonize with the existing and proposed land uses in the vicinity and will be compatible with the physical design aspects, land use intensities, and dwelling unit densities of the neighborhood.

This finding can be made, in that the proposed structure is located in a mixed neighborhood containing a variety of architectural styles, and the proposed garage/second unit is consistent with the land use intensity and density of the neighborhood.

6. That the proposed project will complement and harmonize with the existing and proposed land uses in the vicinity and will be compatible with the physical design aspects, land use intensities, and dwelling unit densities of the neighborhood.

This finding can be made, in that the proposed structure is located in a mixed neighborhood containing a variety of architectural styles, and the proposed garage/second unit is consistent with the land use intensity and density of the neighborhood.

7 That the second unit is located on a residentially zoned parcel or on a parcel designated for residential use in the General Plan, which contains no more than one existing detached, single-family dwelling or where one detached single-family dwelling will be constructed concurrently with the second unit.

The proposed second dwelling unit meets this requirement in that the property is residentially zoned (R-1-10 - Single-family Residential with a 10,000 square foot minimum lot), and has a residential General Plan designation (Urban Low Residential), and the present primary use is one single family dwelling.

8. That the parcel is no smaller than that required by the minimum lot size standards of the zone district, and the second unit is allowed on, and appropriately sized to, the parcel based on the degree of urban services available.

The proposed second dwelling unit meets this requirement in that the property is 14,070 square feet in size and located inside the urban service line with septic waste disposal, allowing a second dwelling unit of up to 640 square feet.

9. That all development standards for the applicable residential zone district shall be satisfied; and the development is consistent with all county policies and ordinances,

Application # OS-OS98 APN: 051-161-05 Owner: John Sanchez Jr

including County Code Section 13.10.681.

The proposed second dwelling unit meets this requirement in that the second dwelling unit meets all applicable site standards for the R-1-10 zone district.

10. That the design of the second unit is consistent with the design and development standards and guidelines set forth in subsection 13.10.681.d.

The proposed second dwelling unit meets this requirement in that the property is 14,070 square feet in size and located inside the urban service line with public sanitation service, allowing a second dwelling unit of up to 640 square feet; and the second dwelling unit will not be located on slopes in excess of 30 percent.

11. That all the requirements of utility service providers have been met, and the sewage disposal system and water supply for the parcel comply with all applicable requirements of County Code Chapters 7.34, 7.71 and 7.73.

The proposed second dwelling unit meets this requirement in that all necessary utilities will be available to the second dwelling unit.

Conditions of Approval

Exhibit A: Project Plans by James Vocelka, Architect, dated 8-22-2005.

- I. This permit authorizes the demolition of a garage, and the construction of a garage with a second unit on the second story. Prior to exercising any rights granted by this permit including, without limitation, any construction or site disturbance, the applicantlowner shall:
 - **A.** Sign, date, and return to the Planning Department one copy of the approval to indicate acceptance and agreement with the conditions thereof.
 - B. Obtain a Demolition Permit from the Santa Cruz County Building Official.
 - C. Obtain a Building Permit from the Santa Cruz County Building Official.
 - D. No development shall occur within the floodway.
 - E. Obtain an Encroachment Permit from the Department of Public Works for all off-site work performed in the County road right-of-way.
 - F. Comply with all requirements of the approved Agricultural Buffer Determination, including a development setback of a minimum of 152 feet from the single-family dwelling to the adjacent CA zoned parcel APN 051-191-02 and 65 feet from APN 051-501-18.
- II. Prior to issuance of a Building Permit the applicantlowner shall:
 - A. Submit proof that these conditions have been recorded in the official records of the County of Santa Cruz (Office of the County Recorder).
 - B. Submit final architectural plans for review and approval by the Planning Department. The final plans shall be in substantial compliance with the plans marked Exhibit "A" on file with the Planning Department. Any changes from the approved Exhibit "A" for this development permit on the plans submitted for the Building Permit must be clearly called out and labeled by standard architectural methods to indicate such changes. Any changes that are not properly called out and labeled will not be authorized by any Building Permit that is issued for the proposed development. The final plans shall include the following additional information:
 - 1. Identify finish of exterior materials and color of roof covering for Planning Department approval. Any color boards must be in 8.5" **x** 11" format.
 - 2. Drainage and erosion control plans.
 - 3. For any structure proposed to be within 2 feet of the maximum height limit

for the zone district, the building plans must include a roof plan and a surveyed contour map of the ground surface, superimposed and extended to allow height measurement of all features. Spot elevations shall be provided at points on the structure that have the greatest difference between ground surface and the highest portion of the structure above. This requirement is in addition to the standard requirement of detailed elevations and cross-sections and the topography of the project site which clearly depict the total height of the proposed structure.

- **4.** Details showing compliance with fire department requirements, including all requirements of the Urban Wildland Intermix Code, if applicable.
- 5. The lowest finish floor of the habitable structure and elements that function as a part of the structure such as furnace or hot water heater must be elevated or the entire structure must be elevated or flood proofed above the level of flooding anticipated during the 100-year flood event. At this site elevation or flood proofing to an elevation of at least 65 feet above mean sea level must occur.
- 6. The second floor storage area may have insulation installed or have interior wall coverings, but not both. It may not be heated or humidified.
- 7. For all new construction, the fully enclosed areas below the lowest floor that are subject to flooding shall be designed to automatically equalize hydrostatic flood forces on exterior walls by allowing for the entry and exit of floodwaters.
- 8. The addition of the second kitchen must be deleted and the main structure remain as a single-family dwelling.
- C. Submit four copies of the approved Discretionary Permit with the Conditions of Approval attached. The Conditions of Approval shall be recorded prior to submittal, if applicable.
- D. Meet all requirements of and pay Zone 7 drainage fees to the County Department of Public Works, Drainage. Drainage fees will be assessed on the net increase in impervious area.
- E. Obtain an Environmental Health Clearance for this project from the County Department of Environmental Health Services.
- **F.** Meet all requirements and pay any applicable plan check fee of the Pajaro Valley Fire Protection District.
- **G.** Submit **3** copies of a soils report prepared and stamped by a licensed Geotechnical Engineer.

- **H.** Pay the current fees for Parks and Child Care mitigation for one bedroom. Currently, these fees are, respectively, \$1,000 and \$109 per bedroom.
- I. Pay the current fees for Roadside and Transportation improvements for one bedroom. Currently, these fees are, respectively, \$367 and \$1,100 per bedroom.
- J. Provide required off-street parking for five cars. Parking spaces must be 8.5 feet wide by 18 feet long and must be located entirely outside vehicular rights-of way. Parking must be clearly designated on the plot plan.
- K. Submit a written statement signed by an authorized representative of the school district in which the project **is** located confirming payment in full of all applicable developer fees and other requirements lawfully imposed by the school district.
- L. Complete and record a Declaration of Restriction to construct a second unit. **You** may not alter the wording of this declaration. Follow the instructions to record and return the form to the Planning Department.
- M. Record a Declaration of restriction to maintain the 2,705 square foot main residence as a single-family dwelling.
- N. Record a Declaration of restriction to maintain the garage and upstairs storage area **as** non-habitable.
- O. After the building plans are approved, an Elevation/Flood proofing Certificate will be mailed to the property owner. A state registered engineer or licensed architect must complete this certificate by indicating the elevation to which flood proofing was achieved before a final building inspection of the structure can occur.
- **P.** A Declaration of Geologic Hazard form prepared by Environmental Planning acknowledging a possible flood hazard to the parcel must be recorded prior to issuance of a building permit.
- III. All construction shall be performed according to the approved plans for the Building Permit. Prior to final building inspection, the applicant/owner must meet the following conditions:
 - **A.** All site improvements shown on the final approved Building Permit plans shall be installed.
 - B. All inspections required by the building permit shall be completed to the satisfaction of the County Building Official.
 - C. The project must comply with all recommendations of the approved **soils** reports.
 - D. Pursuant to Sections 16.40.040 and 16.42.100 of the County Code, if at any time

during site preparation, excavation, or other ground disturbance associated with this development, any artifact or other evidence of an historic archaeological resource or a Native American cultural site is discovered, the responsible persons shall immediately cease and desist from all further site excavation and notify the Sheriff-Coroner if the discovery contains human remains, or the Planning Director if the discovery contains no human remains. The procedures established in Sections 16.40.040 and 16.42.100, shall be observed.

IV. Operational Conditions

- A. The maximum occupancy of a second unit may not exceed that allowed by the State Uniform Housing Code, or other applicable state law, based on the unit size and number of bedrooms in the unit. Rental or permanent occupancy of the second unit shall be restricted for the life of the unit to either:
 - 1. Households that meet the Income and Asset Guidelines requirements established by Board of Supervisors resolution for lower income households; or
 - 2. Senior households, where one household member is sixty-two years of age or older, that meet the Income and Asset Guidelines requirements established by Board resolution for moderate or lower income households; or
 - 3. Persons sharing residency with the property owner and who are related by blood, marriage, or operation of law, or have evidence of a stable family relationship with the property owner.
- B. The property owner shall permanently reside, as evidenced by a Homeowner's Property Tax Exemption on the parcel, in either the main dwelling or the second unit. If the property owner resides in the second unit, either the property owner or the residents of the primary single family dwelling must meet the income or familial requirements described above.
- C. Prior to final inspection approval of the unit, the property owner shall submit a statement to the administering agency, as defined in County Code Subsection 17.10.020(a), indicating whether the second unit will be rented, occupied by family members, or left vacant. Whenever a change in occupancy occurs, the owner shall notify the administering agency, by registered or certified mail, that the occupancy has changed, and indicating the new status of the unit.
- D. If rent is charged, the rent level for the second unit, or for the main unit, if the property owner resides in the second unit, shall not exceed that established by the Section 8 Program of the Department of Housing and Urban Development (HUD) or its successor, or the rent level allowed for affordable rental units pursuant to Chapter 17.10 of the County Code, whichever is higher.
- E. No person, including family members of the owner, shall rent or permanently occupy a second unit unless he/she has first obtained certification of his/her eligibility from the administering agency. The property owner must refer persons who wish to rent or permanently occupy the unit to the administering agency for certification, prior to

- occupancy. The administering agency may charge a fee to the applicant for the certification process.
- F. The owner shall report the occupancy status of the second unit, when requested by the administering agency, at least once every three years. This report shall include the status of the unit, the name of the current occupant(s) and the monthly rent charged, if applicable.
- G. In the event that future County inspections of the subject property disclose noncompliance with any Conditions of this approval or any violation of the County Code, the owner shall pay to the County the full cost of such County inspections, including any follow-up inspections and/or necessary enforcement actions, up to and including permit revocation.
- V. As a condition of this development approval, the holder of this development approval ("Development Approval Holder"), is required to defend, indemnify, and hold harmless the COUNTY, its officers, employees, and agents, from and against any claim (including attorneys' fees), against the COUNTY, it officers, employees, and agents to attack, set aside, void, or annul this development approval of the COUNTY or any subsequent amendment of this development approval which is requested by the Development Approval Holder.
 - A. COUNTY shall promptly notify the Development Approval Holder of any claim, action, or proceeding against which the COUNTY seeks to be defended, indemnified, or held harmless. COUNTY shall cooperate fully in such defense. If COUNTY fails to notify the Development Approval Holder within sixty (60) days of any such claim, action, or proceeding, or fails to cooperate fully in the defense thereof, the Development Approval Holder shall not thereafter be responsible to defend, indemnify, or hold harmless the COUNTY if such failure to notify or cooperate was significantly prejudicial to the Development Approval Holder.
 - B. Nothing contained herein shall prohibit the COUNTY from participating in the defense **of** any claim, action, or proceeding if both of the following occur:
 - 1. COUNTY bears its own attorney's fees and costs; and
 - 2. COUNTY defends the action in good faith.
 - C. <u>Settlement</u>. The Development Approval Holder shall not be required to pay or perform any settlement unless such Development Approval Holder has approved the settlement. When representing the County, the Development Approval Holder shall not enter into any stipulation or settlement modifymg or affecting the interpretation or validity of any of the terms or conditions of the development approval without the prior written consent **of** the County.
 - D. <u>Successors Bound</u>. "Development Approval Holder" shall include the applicant and the successor'(s) in interest, transferee(s), and assign(s) of the applicant.

Minor variations to this permit which do not affect the overall concept **c** density may be approved by the **Plarning** Director at the request of the applicant or **staff** in accordance with Chapter 18.10 of the County Code.

Please note: This permit expires on the expiration date listed below **unless** you obtain the required permits and commence construction.

Approval Date:	2-16-2007	
Effective Date:	3-02-2007	
Expiration Date:	3-02-2009	
Don Bussey Deputy Zoning Administrate	Joan Van der Hoeven r Project Planner	

Appeals: Any property owner, or other person aggrieved, or any other person whose interests **are** adversely affected by any act or determination of **the** Zoning Administrator, may appeal the act or determination to the Planning Commission in accordance with chapter 18.10 of the Santa Cruz County Code.

CALIFORNIA ENVIRONMENTAL QUALITY ACT NOTICE OF EXEMPTION

The Santa Cruz County Planning Department has reviewed the project described below and has determined that it is exempt from the provisions of CEQA as specified in Sections 15061 - 15332 of CEQA for the reason(s) which have been specified in this document.

Application Number: 05-0598 Assessor Parcel Number: 051-161-05 Project Location: 48 College Road, Watsonville CA 95076
Project Description: Proposal to construct a garage with a second unit on the second floor
Person or Agency Proposing Project: Marie Sanchez
Contact Phone Number: (831) 596-5435
A The proposed activity is not a project under CEQA Guidelines Section 15378. B The proposed activity is not subject to CEQA as specified under CEQA Guidelines Section 15060(c). C Ministerial Project involving only the use of fixed standards or objective measurements without personal judgment. D Statutory Exemption other than a Ministerial Project (CEQA Guidelines Section 15260 to 15285).
Specify type:
E. X Categorical Exemption
Specify type: Section 15303 New Construction of small structures
F. Reasons why the project is exempt:
accessory structures are exempt
In addition, none of the conditions described in Section 15300.2 apply to this project.
Joan Van der Hoeven, Project Planner Date: February 16,2007



Staff Report to the **Agricultural Policy Advisory Commission**

Application Number: 05-0598

Applicant: Mane Sanchez Date: January 18,2007 Owner: John Sanchez Agenda Item #: 30 APN: 051-161-05 Time: 1:30p.m.

Project Description: Proposal to demolish an existing garage and to construct a new garage with a second unit on the second floor.

Location: Property located on the south side of College Drive, about 600 feet east from east Lake Avenue, at 48 College Drive in Watsonville.

Permits Required: Agricultural Buffer Setback Determination, Residential Development Permit, Geologic Hazards Assessment

Staff Recommendation:

- Certification that the proposal is exempt from further Environmental Review under the California Environmental Quality Act.
- Approval of Application 05-0598; based on the attached findings and conditions.

Exhibits

Α.	Project plans	G.	Comments & Correspondence
В.	Findings	Н.	Geologic Hazards Assessment dated
C.	Conditions		10-03-2005
D.	Categorical Exemption (CEQA	1.	Geotechnical report acceptance letter
	determination)		dated 10-03-2006
E.	Assessor's parcel map, Location map	J.	Site photographs
F.	Zoning map, General Plan map		

Parcel Information

Parcel Size: 14,070 square feet Existing Land Use - Parcel: Single-family residence

Existing Land Use - Surrounding: Single-family residences, commercial agriculture

College Road Project Access: Planning Area: Pajaro Valley

R-UL (Urban Low Residential) Land Use Designation:

> County of Santa Cruz Planning Department 701 Ocean Street, 4th Floor. Santa Cruz CA 95060

Application # 05-0598
APN 051-161-05
Owner John Sanchez

rage 2

Zone District: R-1-10-GH (Single-family Residential/10,000 square

foot minimum parcel size)

Supervisorial District: Fourth (District Supervisor: Campos)

Within Coastal Zone: ___ Inside ___X Outside

Environmental Information

Geologic Hazards: Mapped floodplain, See GHA Exhibit H

Soils: Baywood loamy sand Fire Hazard: Not a mapped constraint

Slopes: 0-2 percent slopes

Env. Sen. Habitat: Mapped biotic/no physical evidence on site

Grading: No grading proposed

Tree Removal: No trees proposed to be removed

Scenic: Not a mapped resource
Drainage: Existing drainage adequate

Archaeology: Not mapped/no physical evidence on site

Services Information

Inside Urban/Rural Services Line: Yes No Water Supply: City of Watsonville

Sewage Disposal: Salsipuedes Sanitation District Fire District: Pajaro Valley Fire Service Area

Drainage District: Zone 7 Flood Control/Water Conservation District

Analysis and Discussion

The proposed project is to construct a two story accessory structure with an 840 square foot garage below and a 499 square foot second unit with 148 square feet of storage above on site with an existing single-family dwelling of 2,705 square feet on a 14,070 square foot parcel. The proposed second unit may not exceed 640 square feet within the Urban Services Line as per County Code Section 13.10.681.d.2, nor more than 17 feet in height without a Level V Development Permit. An existing non-conforming garage within the required side setback is **to** be removed from the site. The project is located at 48 College Road in Watsonville. The building site is within 200 feet of Commercial Agricultural land across Salsipuedes Creek to the south. The existing single-family dwelling is within 200 feet of CA zoned land across College Road, **APN** 051-501-18, the 4.3 Salesian Society parcel. The applicant is requesting a reduction in the 200-foot agricultural buffer setback to 15 feet from the rear property line and a total of 152 feet across intervening residential parcels and Salsipuedes Creek to APN 051-191-02 and a second setback from CA land across College Road and a reduction of 65 feet from APN 051-501-18.

The subject property is characterized by flat topography. The parcel is located within the Urban Services Line and may be characterized as a residential neighborhood. The parcel carries an Urban Low Residential (R-UL) General Plan designation and the implementing zoning is (R-1-10-GH) Single-family Residential/10,000 square foot minimum parcel size. As the parcel is located within the flood plain of Salsipuedes Creek, a Geologic Hazards Assessment was completed (Exhibit H) which determined that the habitable portion of the structure must be elevated to 65 feet above mean



APN: 051-161-05 Owner John Sanchez

sea level and that flood proofing features be incorporated in building design. Commercial Agriculture zoned land is situated within 200 feet at the south side of the parcel at Assessor's Parcel Number 051-191-02, the 45-acre Stolich orchard off Condit Lane, Watsonville. Plans show over 200 feet to CA used land, and about 152 feet to CA zoning. The CA land to the north APN 051-501-18, across College Avenue, is separated by a 25-foot front setback and the 40-foot width of College Road.

A reduced agricultural buffer is recommended due to the fact that the 200-foot setback would not allow sufficient building area if the required setbacks were maintained from the adjacent Commercial Agriculture zoned properties. The parcel is 62 feet wide and 237 feet deep. The applicant is proposing a solid wood board, six-foot fence at the rear (south) side of the parcel with an evergreen hedge of plantings to reduce the impact of residential activities on the existing agricultural use, and to therefore protect the agricultural interests on the Commercial Agriculture zoned parcel. The applicant shall further be required to record a Statement of Acknowledgement regarding the issuance of a county building permit in an area determined by the County of Santa Cruz to be subject to Agricultural-Residential use conflicts.

Recommendation

- Certification that the proposal is exempt from further Environmental Review under the California Environmental Quality Act.
- Staff recommends that your Commission APPROVE the Agricultural Buffer Reduction from 200 feet to about 152 feel to the single-family dwelling from the adjacent CA zoned property known as APN 051-191-02 and to about 65 feet from the adjacent CA zoned property known as APN 051-501-18, proposed under Application # 05-0598, based on the attached findings and recommended conditions.

Supplementary reports and information referred to in this report are on file and available for viewing at the Santa Cruz County Planning Department, and are hereby made a part of the administrative record for the proposed project.

The County Code and General Plan, as well as hearing agendas and additional information are available online at: www.co.santa-cruz.ca.us

Report Prepared By: Joan Van der Hoeven

Santa Cruz County Planning Department

701 Ocean Street, 4th Floor Santa Cruz CA 95060

Phone Number: (831) 454-SI74 E-mail: pln140@co.santa-cruz.ca.us

Report Reviewed By:

Don Bussey

Principal Planner

Development Review

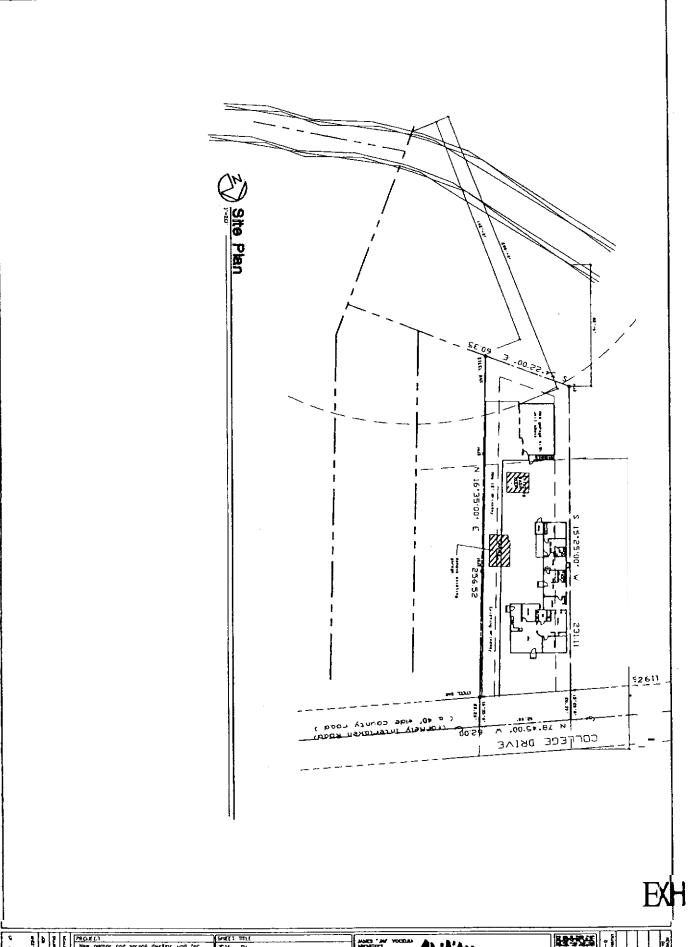
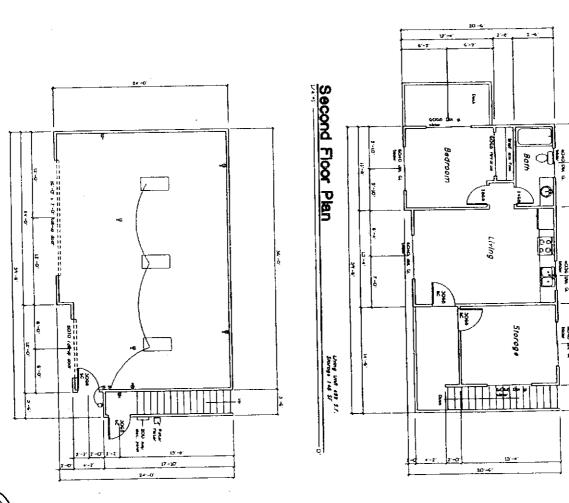


EXHIBIT A

,	Davin CAD	New garage and second dwelling unit for: John Samchez 48 Catage Rood	Sile Pion	MACH 'AN' VOCEDAN ANGER THE STATE OF THE STA	de la	BE WOOD
	8 9	Watsonitte, Ca A.P. # 051-161-05 PHONE: (631)-750-0844	1 ~	THE RES INC.		> <u> </u> 3



EXHIBIT

A

Q Q Q Q Q Q Q Q Q Q	-	ANOTES IN VOCAMA ALLEN AND	22 12 12 12 12 12 12 12 12 12 12 12 12 1

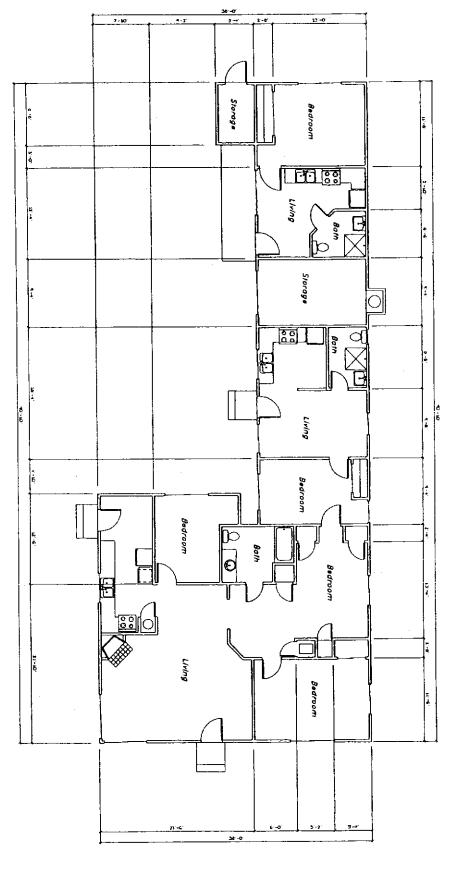
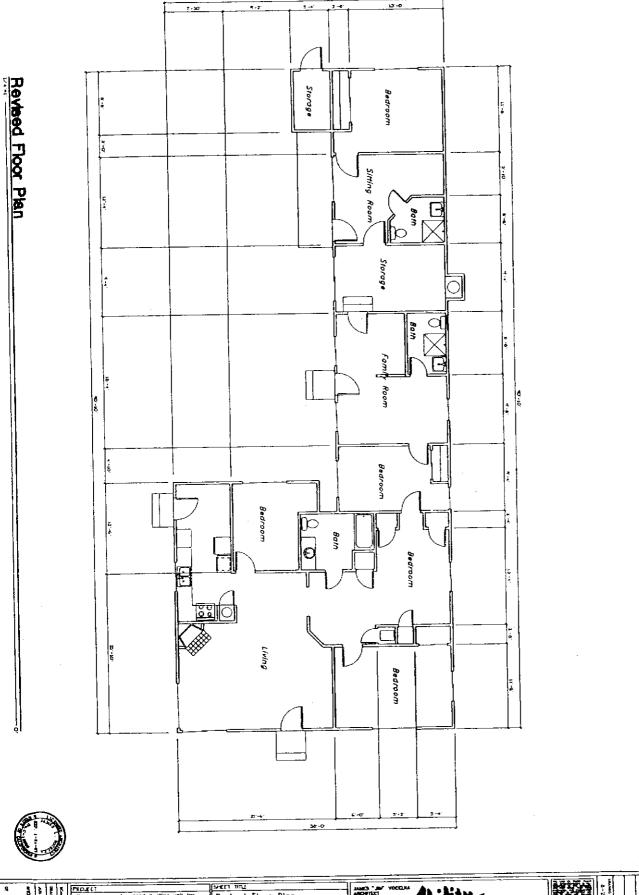


EXHIBIT A

Existing Floor Plon | PROJECT | New gorage and second decling unit for. | John Sanchez | 45 Callege Road Witsonies (CA | AF. # 051-161-05. PHONE (651)-750-0844

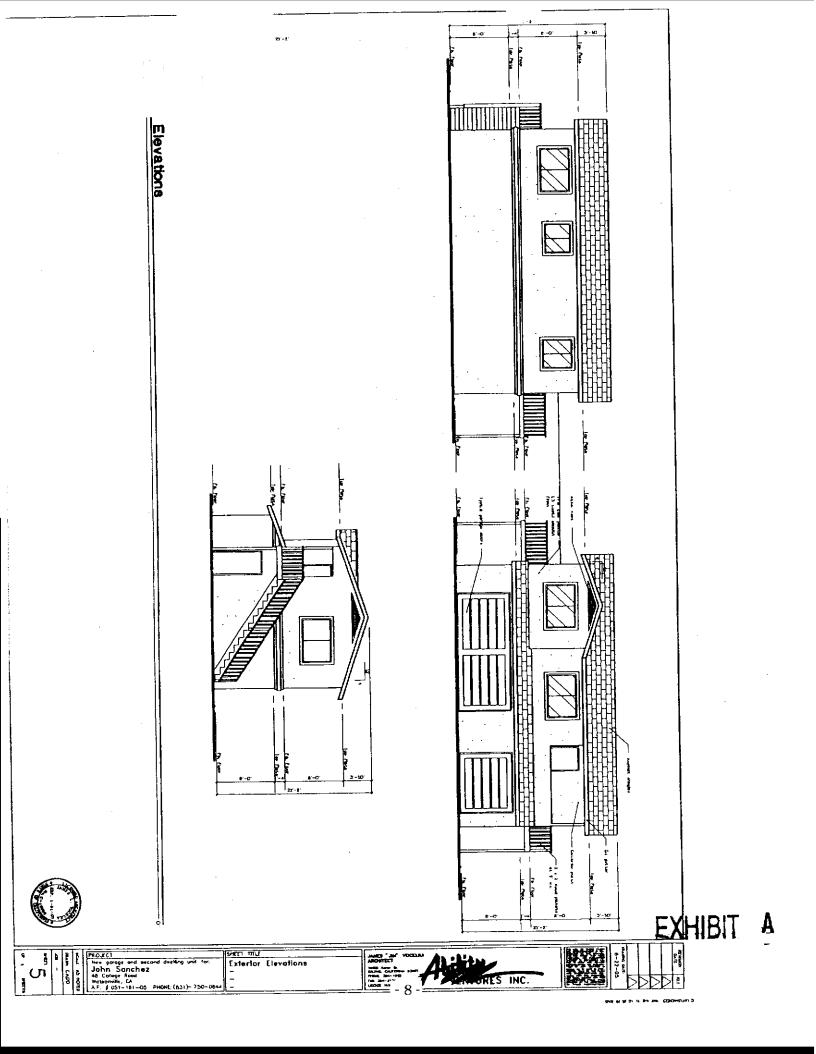




EXHIB! A

Revised Floor Plan

| Solid Black | PROJECT | New goroge and second duelting unit for plan | Project | Plan | Project | Plan | P



Required Findings for Agricultural Buffer Setback Reduction County Code Section 16.50.095(b)

- 1. Significant topographical differences exist between the agricultural and non-agricultural uses which eliminate the need for a 200 foot setback; or
- 2. Permanent substantial vegetation or other physical barners exist between the agricultural and non-agricultural uses which eliminate the need for a 200 foot buffer setback; or a lesser setback distance is found to be adequate to prevent conflicts between the non-agricultural development and the adjacent agricultural uses, based on the establishment of a physical barner, unless it is determined that the installation of a barner will hinder the affected agricultural use more than it would help it, or would create a serious traffic hazard on a public or private right-of-way; and/or some other factor which effectively supplants the 200 foot buffering distance to the greatest degree possible; or

The habitable structure is proposed to be set back 15 feet from the property line and a total of 152 feet across intervening residential properties and Salsipuedes Creek to adjacent Commercial Agriculture zoned land. With the 110 foot width of the intervening residential properties and the Salsipuedes Creek right-of-way, the effective agricultural setback would be proposed to be 152 feet where 200 feet are required. An effective bamer consisting of a six-foot tall solid wood board fence enhanced with evergreen shrubs would be adequate to prevent conflicts between the non-agricultural development and the adjacent Commercial Agriculture zoned land of APN 051-191-02. This barrier, as proposed, shall not create a hazard in terms of the vehicular sight distance necessary for safe passage of traffic as it is the rear yard and not adjacent to any right of way.

The 40-foot width of College Road and the 25-foot front yard setback to the existing dwelling are sufficient to establish a barner to the CA land to the north, APN 051-501-18. Tall vegetative screening would create a serious traffic hazard in the front yard.

3. The imposition of a 200 foot agricultural buffer setback would preclude building on a parcel of record as of the effective date of this chapter, in which case a lesser buffer setback distance may be permitted, provided that the maximum possible setback distance is required, coupled with a requirement for a physical bamer, or vegetative screening Or other techniques to provide the maximum buffering possible, consistent with the objective of permitting building on a parcel of record.

EXHIBIT

Application # 05-0598 APN 051-161-05 Owner John Sanchez

Development Permit Findings

1. That the proposed location of the project and the conditions under which it would be operated or maintained will not be detrimental to the health, safety, or welfare of persons residing or working in the neighborhood or the general public, and will not result in inefficient or wasteful use of energy, and will not be materially injurious to properties or improvements in the vicinity.

This finding can be made, in that the project is located in an area designated for residential uses and is not encumbered by physical constraints to development. Construction will comply with prevailing building technology, the Uniform Building Code, and the County Building ordinance to insure the optimum in safety and the conservation of energy and resources. The proposed garage/second unit will not deprive adjacent properties or the neighborhood of light, air, or open space, in that the structure meets all current setbacks that ensure access to light, air, and open space in the neighborhood.

2. That the proposed location of the project and the conditions under which it would be operated **or** maintained will be consistent with all pertinent County ordinances and the purpose of the zone district in which the site is located.

This finding can be made, in that the proposed location of the garage/second unit and the conditions under which **it** would be operated or maintained will be consistent with all pertinent County ordinances and the purpose of the R-1-10 zone district in that the primary use of the property remains one single-family dwelling that meets all current site standards for the zone district. **An** existing non-conforming detached garage is to be removed from the site.

3. That the proposed use is consistent with all elements of the County General Plan and with any specific plan which has been adopted for the area.

This finding can be made, in that the proposed garage/second unit use is consistent with the use and density requirements specified **for** the R-UL Residential Urban Low land use designation in the County General Plan.

The proposed garage with second unit and storage area above will not adversely impact the light, solar opportunities, air, and/or open space available to other structures or properties, and meets all current site and development standards for the zone district as specified in Policy 8.1.3 (Residential Site and Development Standards Ordinance), in that the accessory structure will not adversely shade adjacent properties, and will meet current setbacks for the zone district that ensure access to light, air, and open space in the neighborhood.

The proposed garage/second unit will not be improperly proportioned to the parcel size or the character of the neighborhood **as** specified in General Plan Policy 8.6.1 (Maintaining a Relationship Between Structure and Parcel Sizes), in that the proposed garage/second unit will comply with the site standards for the R-I-10 zone district (including setbacks, lot coverage, floor area ratio, height, and number of stones) and will result in a structure consistent with a design that could be approved on any similarly sized lot in the vicinity.

A specific plan has not been adopted for this portion of the County

4. That the proposed use will not overload utilities and will not generate more than the acceptable level of traffic on the streets in the vicinity.

This finding can be made, in that the proposed garage with second unit above is to be constructed on an existing developed lot. The expected level of traffic generated by the proposed project is anticipated to be only one peak trip per day (1 peak trip per dwelling unit), such an increase will not adversely impact existing roads and intersections in the surrounding area of College Road.

5. That the proposed project will complement and harmonize with the existing and proposed land uses in the vicinity and will be compatible with the physical design aspects, land use intensities, and dwelling unit densities of the neighborhood.

This finding can be made: in that the proposed structure is located in a mixed neighborhood containing a variety of architectural styles, and the proposed garage/second unit is consistent with the land use intensity and density of the neighborhood.

Application #: 05-0598 APN: 051-161-05 Owner: John Sanchez

Conditions of Approval

Exhibit A: Project plans 5 Sheets by James Vocelka, Architect dated 8-22-2005

- 1. This permit authorizes construction of a detached accessory structure consisting of a garage below and second unit above and an Agricultural Buffer Setback reduction from the proposed residential use to APN 051-191-02 and APN 051-501-18. Prior to exercising any rights granted by this permit, including, without limitation, any construction or site disturbance, the applicant/owner shall:
 - A. Sign, date, and return to the Planning Department one copy of the approval to indicate acceptance and agreement with the conditions thereof.
 - B. Obtain a Building Permit from the Santa Cruz County Building Official
 - C. No development shall occur within the floodway
- 11. Prior to issuance of a Building Permit the applicant/owner shall:
 - A. Submit final architectural plans for review and approval by the Planning Department. The final plans shall be in substantial compliance with the plans marked Exhibit "A" on file with the Planning Department. Any changes from the approved Exhibit "A" for this development permit on the plans submitted for the Building Permit must be clearly called out and labeled by standard architectural methods to indicate such changes. *Any* changes that are not properly called out and labeled will not be authorized by any Building Permit that is issued for the proposed development. The final plans shall include the following additional information:
 - 1. A development setback of a minimum of 152 feet from the single-family dwelling to the adjacent Commercial Agriculture zoned parcel APN 051-191-02 and 65 feet from APN 051-501-18.
 - 2. Final plans shall show the location of the vegetative buffering bamer (and any fences/walls used for the purpose ofbuffering adjacent agricultural land) which shall be composed of drought tolerant shrubbery. The shrubs utilized shall attain a minimum height of six feet upon maturity. Species type, plant sizes and spacing shall be indicated on the final plans for review and approval by Planning Department staff.
 - 3. The lowest finish floor of the habitable structure and elements that function as a part of the structure such as furnace or hot water heater must be elevated or the entire structure must be elevated or flood proofed above the level of flooding anticipated during the 100-year flood event. At this site elevation or flood proofing to an elevation of at least 65 feet above mean sea level must occur.

- 4. For all new construction the fully enclosed areas below the lowest floor that are subject to flooding shall be designed to automatically equalize hydrostatic flood forces on exterior walls by allowing for the entry and exit of floodwaters.
- 5. Provide evidence that the triplex was constructed with all required permits or obtain all required permits. If the triplex cannot be built; convert the structure to one single family dwelling with interior access to each room.
- B. The owner shall record a Statement of Acknowledgement, as prepared by the Planning Department, and submit proof of recordation to the Planning Department. The statement of Acknowledgement acknowledges the adjacent agricultural land use and the agricultural buffer setbacks.
- C. Record a Declaration of Restriction to maintain the 2,705 square foot main residence as a Single-Family Dwelling.
- D. Record a Declaration of Restriction to retain the garage and upstairs storage as non-habitable.
- E. Record the attached Declaration of Restrictions to maintain a second unit. The Declaration of Restrictions includes reference to the deed under which the property was acquired by the present owner and states the conditions under which it is allowed. YOU MAY NOT ALTER THE WORDING OF THIS DECLARATION.
- F. After the building plans are approved: an Elevation/Flood proofing Certificate will be mailed to the property owner. A state-registered engineer or licensed architect must complete this certificate by indicating the elevation to which flood proofing was achieved before a final building inspection of the structure can occur.
- G. A Declaration of Geologic Hazard form prepared by Environmental Planning acknowledging a possible flood hazard to the parcel must be recorded prior to issuance of a building permit.
- H. Comply with all requirements of the Public Works Drainage Division, including payment of any fees required for Zone 7 Flood Control/Water Conservation District.
- I. Comply with all requirements of the Pajaro Valley Fire Service Area
- J. Pay the required Child Care fees for one bedroom. The current fee is \$1 09 but is subject to change.
- K. Pay the required Park Dedication fee for the Pajaro Valley Planning Area. The current fee is \$1,000per bedroom, but is subject to change.
- L. Pay the required Department of Public Works Roadside and Transportation

Improvement fees for the Pajaro Valley Planning Area The current fees are \$367 and \$1,100 respectively, but are subject to change

- M. Provide five (5) on site parking spaces as per County Code section 13.10.552.a.
- N. The second floor storage area may have insulation installed or have interior wall coverings, but not both. It may not be heated or humidified.
- All construction shall be performed according to the approved plans for the building permit. Prior to final building inspection, the applicant/owner must meet the following conditions:
 - A. The agricultural buffer setbacks shall be met as verified by the County Building Inspector.
 - B. The required vegetative and/or physical barner shall be Installed. The applicant/owner shall contact the Planning Department's Agricultural Planner, a minimum of three working days in advance to schedule an inspection to **verify** that the required barner (vegetative and/or other) has been completed.
 - C. All inspections required by the building permit shall be completed to the satisfaction of the County Building Official and/or the County Senior Civil Engineer.

IV. Operational Conditions

- A. The vegetative and physical barner shall be permanently maintained
- B. All required Agricultural Buffer Setbacks shall be maintained
- C. The placement of fill shall be allowed only when necessary. The amount allowed will not exceed 50 cubic yards and only as part of a permitted development and only if it can be demonstrated through environmental review that the fill will not have adverse cumulative impacts.
- D. In the event that future County inspections of the subject property disclose non-compliance with any Conditions of this Approval or any violation of the County Code, the owner shall pay to the County the full cost of such County inspections, up to and including permit revocation.
- E. The maximum occupancy of a second unit may not exceed that allowed by the State Uniform Housing Code, or other applicable state law, based on the unit size and number of bedrooms in the unit. Rental or permanent occupancy of the second unit shall be restricted for the life of the unit to either:
 - Households that meet the Income and Asset Guidelines requirements established by Board of Supervisors resolution for lower income households; or

Application #: 05-0598 APN: **051-**161-05 **Owner:** John **Sanchez**

- 2. Senior households, where one household member is sixty-two years of age or older, that meet the Income and Asset Guidelines requirements established by Board resolution for moderate or lower income households; or
- 3. Persons sharing residency with the property owner and who are related by blood, mamage, or operation of law, or have evidence of a stable family relationship with the property owner.
- F. The property owner shall permanently reside, as evidenced by a Homeowner's Property Tax Exemption on the parcel, in either the main dwelling or the second unit. If the property owner resides in the second unit, either the property owner or the residents of the primary single family dwelling must meet the income or familial requirements described above.
- G Prior to final inspection approval of the unit, the property owner shall submit a statement to the administering agency, as defined in County Code Subsection 17.10.020(a), indicating whether the second unit will be rented, occupied by family members, or left vacant. Whenever a change in occupancy occurs, the owner shall notify the administering agency, by registered or certified mail, that the occupancy has changed, and indicating the new status of the unit.
- H If Tent is charged, the rent level for the second unit, or for the main unit, if the property owner resides in the second unit; shall not exceed that established by the Section 8 Program of the Department of Housing and Urban Development (HUD) or its successor, or the rent level allowed for affordable rental units pursuant to Chapter 17.10 of the County Code: whichever is higher.
- I. No person, including family members of the owner: shall rent or permanently occupy a second unit unless he/she has first obtained certification of his/her eligibility from the administering agency. The property owner must refer persons who wish to reni or permanently occupy the unit to the administering agency for certification; prior to occupancy. The administering agency may charge a fee to the applicant for the certification process.
- J. The owner shall report the occupancy status of the second unit, when requested by the administering agency, at least once every three years. This report shall include the status of the unit, the name of the current occupant(s) and the monthly rent charged, if applicable.
- V. As a condition of this development approval, the holder of this development approval ("Development Approval Holder"), is required to defend, indemnify, and hold harmless the COUNTY, its officers, employees, and agents, from and against any claim (including attorneys' fees), against the COUNTY; it officers, employees, and agents to attack, set aside, void, or annul this development approval of the COUNTY or any subsequent amendment of this development approval which is requested by the Development Approval Holder.

Application # 05-0598 APN 051-161-05 Owner John Sanchez

- A. COUNTY shall promptly notify the Development Approval Holder of any claim, action, or proceeding against which the COUNTY seeks to be defended, indemnified; or held harmless. COUNTY shall cooperate fully in such defense. If COUNTY fails to notify the Development Approval Holder within sixty (60) days of any such claim: action, or proceeding, or fails to cooperate fully in the defense thereof, the Development Approval Holder shall not thereafter be responsible to defend, indemnify, or hold harmless the COUNTY if such failure to notify or cooperate was significantly prejudicial to the Development Approval Holder.
- **B.** Nothing contained herein shall prohibit the COUNTY from participating in the defense of any claim, action, or proceeding if both of the following occur:
 - 1. COUNTY bears its own attorney's fees and costs; and
 - 2. COUNTY defends the action in good faith
- C. <u>Settlement</u>. The Development Approval Holder shall not be required to pay or perform any settlement unless such Development Approval Holder has approved the settlement. When representing the County, the Development Approval Holder shall not enter into any stipulation or settlement modifying or affecting the interpretation or validity of any of the terms or conditions of the development approval without the prior written consent of the County.
- D. <u>Successors Bound</u>. "Development Approval Holder" shall include the applicant and the successor'(s) in interest, transferee(s), and assign(s) of the applicant

Minor Vanations lo this permit which do not affect the overall concept or density may be approved by the Planning Director at the request of the applicant or **staff** in accordance with Chapter 18.10 of the County Code.

Please note: This permit expires on the expiration date listed below unless you obtain the required permits and commence construction.

Approval Date: 1-18-2007

Effective Date: 2-01-2007

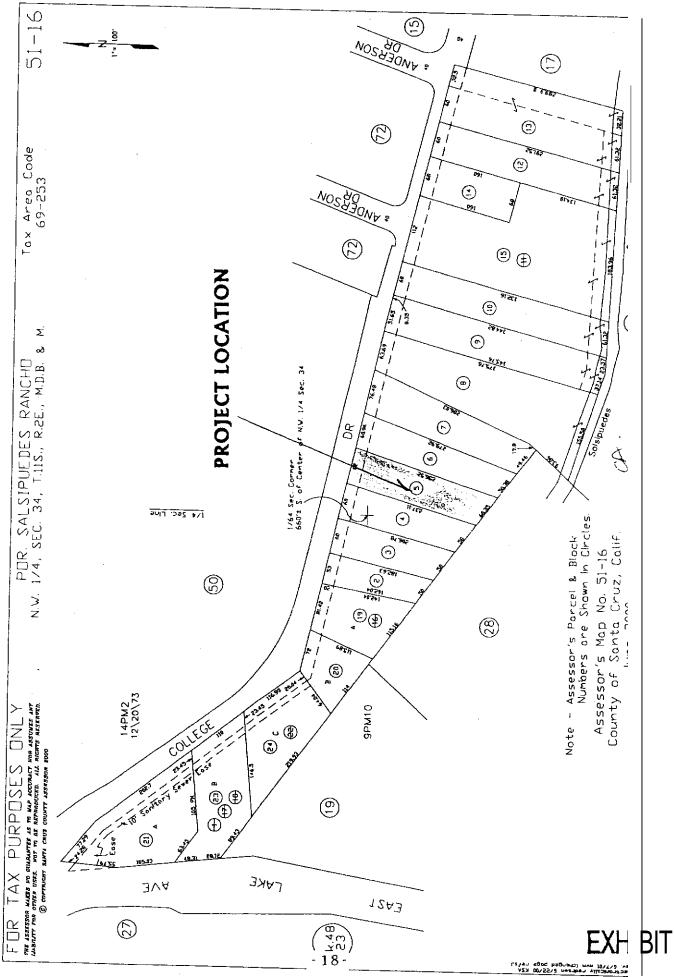
Expiration Date: 2-01-2009

Appeals: **Any** property owner, or other person aggrieved, or any other person whose interests are adversely affected by any act or determination of the Agricultural Policy Advisory Commission under the provisions of County Code Chapter 16.50, **may** appeal the act or determination to **the** Board of Supervisors in accordance with chapter 18.10 **of** the Santa Cruz County Code.

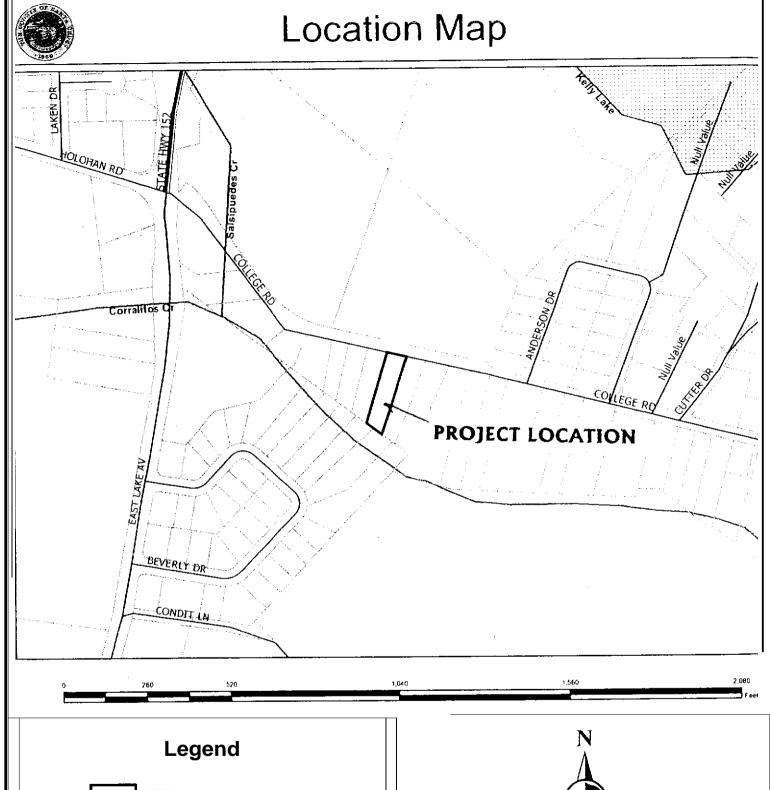
CALIFORNIA ENVIRONMENTAL QUALITY ACT NOTICE OF EXEMPTION

The Santa Cruz County Planning Department has reviewed the project described below and has determined that it is exempt from the provisions of CEQA as specified in Sections 15061 - 15332 of CEQA for the reason(s) which have been specified in this document.

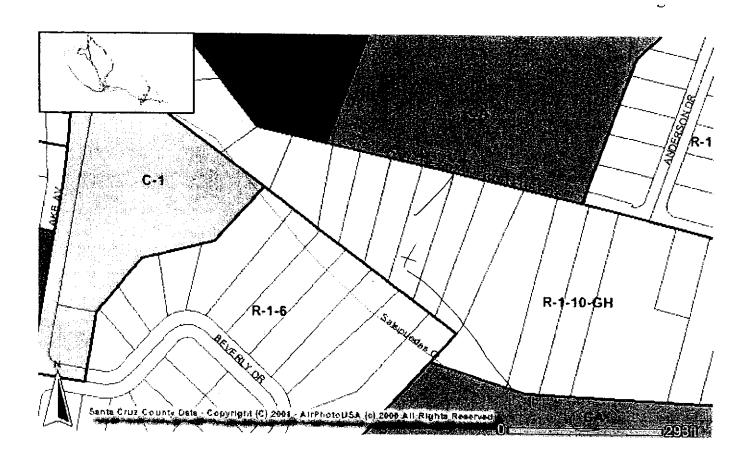
Application Number: 05-0598 Assessor Parcel Number: 051-161-05 Project Location: 48 College Road, Watsonville CA 95076
Project Description: Agricultural Buffer Setback Determination
Person or Agency Proposing Project: Marie Sanchez
Contact Phone Number: 831-728-7017
A The proposed activity is not a project under CEQA Guidelines Section 15378. B The proposed activity is not subject to CEQA as specified under CEQA Guidelines Section 15060(c). C Ministerial Project involving only the use of fixed standards or objective
measurements without personal judgment. D. Statutory Exemption other than a Ministerial Project (CEQA Guidelines Section 15260 to 15285).
Specify type:
EX Categorical Exemption
Specify type: Class 1 - New small structure (Section 15301)
F. Reasons why the project is exempt:
New construction of small structure
In addition- none of the conditions described in Section 15300.2 apply to this project
Joan Van der Hoeven, Project Planner Date: 1-18-2007
Joan Van der Hoeven, Project Planner



BIT E





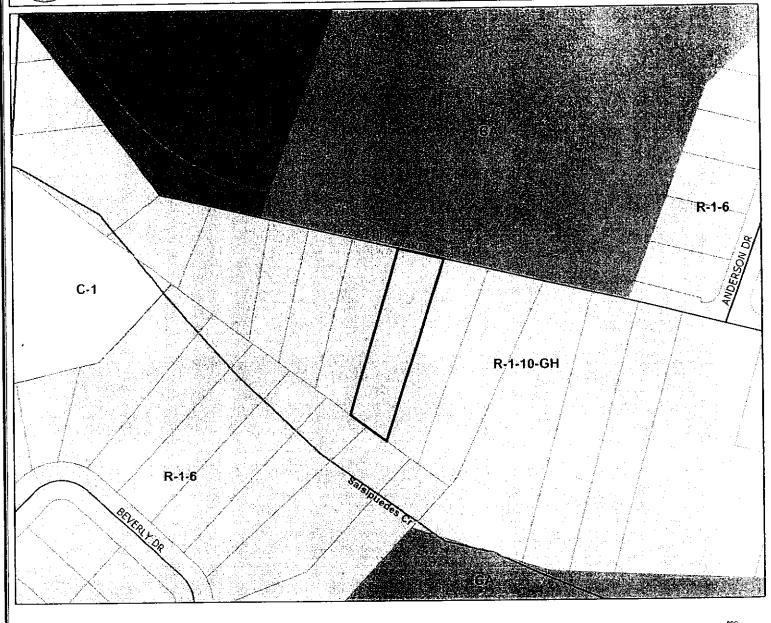


CA - 051-191-02 (Stolick), ordan/Rusolman 45.71 acres 225 condit la, Watsomille

> 051-501 8 - Solesian society 4.3 acres



Zoning Map





APN 051-161-05

Streets

Assessors Parcels

PERENNIAL STREAM

AGRICULTURE COMMERCIAL (CA)

PUBLIC FACILITY (PF)

COMMERCIAL-NEIGHBORHOOD (C-1)

RESIDENTIAL-SINGLE FAMILY (R-1)

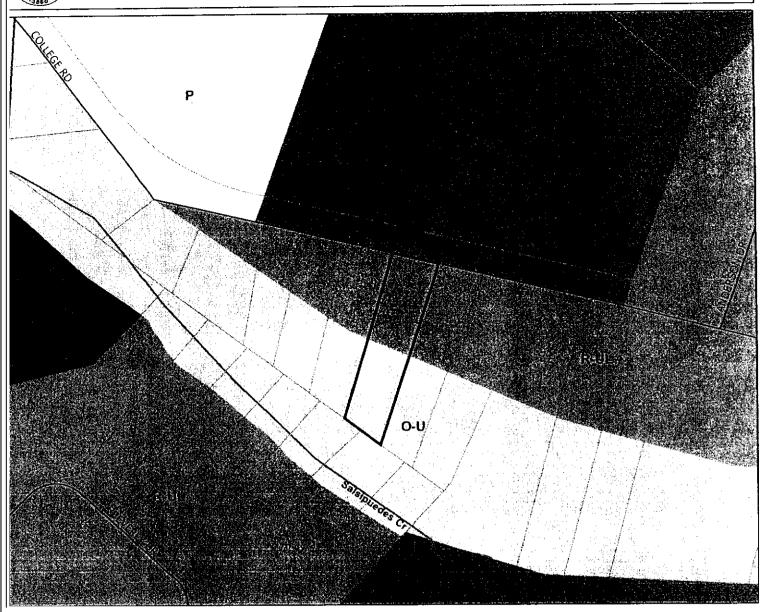


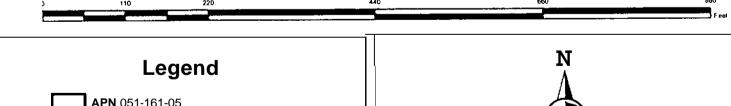
Map Created by
County of Santa Cruz
Planning Department
September 2005
EXHIBIT

Ļ



General Pian Designation Map





-22-

APN 051-161-05 Streets Assessors Parcels PERENNIAL STREAM Agriculture (AG) Residential - Urban Low Density (R-UL) Urban Open Space (O-U) Public Facililes (P) Cornmercial-Neighborhood(C-N)



Map Created by County of Santa Crui Planning Department September 2005

EXHIBIT

COUNTY OF SANTA CKUZ Discretionary Application Comments

Project Planner: Joan Van Der Hoeven

Application No.: 05-0598

APN: 051-161-05

Date: November 15, 2006

lime: 11:12:24

Page: 1

Environmental Planning Completeness Commenls

09/21/05 - While this application requires a Soil Report Review & the project description so indicates, no Soil Report was included in the file received by E.P. Additionally the Plan indicates construction of a new driveway. However no grading or erosion control information is included in the plans. This application cannot be considered complete until all proposed grading or ground disturbance is depicted on the plans and the Soils Report has been submitted, reviewed and accepted Kevin Crawford ======== UPDATED ON SEPTEMBER 29. 2005 BY ROBERT S LOVELAND ========

- 1. The "Geological Hazards Assessment" (GHA) has not been completed as of this date
- 2. The biotic resource mapped for this location will not be negatively impacted by the proposed project. NOTE: A detailed drainage plan is required as part of the "conditions of approval". If the drainage from this development is directed to the creek, then some form of acceptable treatment will be required.

Environmental Planuing Miscellaneous Commenls

Conditions of Approval:

- 1. Submit a detailed grading/drainage plan for review
- 2. Submit a detailed erosion/sediment control plan for review
- 3 Submit a "Plan Review" letter from the project geotechnical engineer
- 4. Submit a completed and recorded "Declaration of Geologic Hazards" form prior to building permit issuance.

Project Review Completeness Comments

Project Review Miscellaneous Comments

Discretionary Commenls · Continued

Project Planner: Joan Van Der Hoeven Date: November 15, 2006 lime: 11:12:24 Application No.: 05-0598 APN: 051-161-05 Page: 2 ======= REVIEW ON SEPTEMBER 21. 2005 BY JOAN VAN DER HOEVEN = applicant shall record an agricultural statement of acknowledgement. ----- UPDATED ON OCTOBER 11, 2005 BY JOAN VAN DER HGEVEN = Geologic Hazards Assessment COMPLETED 10-03-05 De Grassi **Dpw Drainage Completeness Commenls** LATEST COMMENTS HAVE NOT YET BEEN SENT TO PLANNER FOR THIS AGENCY ====== REVIEW ON OCTOBER 13. 2005 BY JOHN G LUMICAO ======= 1. Show on the site plans how the storm runoff from the new concrete driveway will be handled. Storm runoff generated by new impervious areas should not adversely affect adjacent properties. In addition drainage patterns or paths should not be al tered 2. While it is shown on the elevation plans that roof runoff will be directed to downspouts. Show the location of these downspouts on the site plans. Include energy dissipators at the end of the downspouts to prevent scouring. Indicate on the plans the general ground cover around the project site. 3. Zone 7 fees will be assessed on the net increase in impervious area due to this project **Dpr Drainage Miscellaneous Comments** LATEST COMMENTS HAVE NOT VET BEEN SENT TO PLANNER FOR THIS AGENCY ====== REVIEW ON OCTOBER 13. 2005 BY JOHN G LUMICAO ======== See completeness comments Dpw Driveway/Encroachment Completeness Commenls ======= REVIEW ON SEPTEMBER 23. 2005 BY RUTH L ZADESKY = ====== UPDATED ON SEPTEMBER 27, 2005 BY RUTH L ZADESKY ======== Dpw Driveway/Encroachment Miscellaneous Commenls ====== REVIEW ON SEPTEMBER 23. 2005 BY RUTH L ZADESKY ====== No comment. ======= UPDATED ON SEPTEMBER 27. 2005 BY RUTH L ZADESKY == Driveway to conform to County Design Criteria Standards. Encroachment permit required for all off-site work in the County road right-of-way Fencing is not allowed within the County road right-of-way. **Dpw Road Engineering Completeness Comments** ====== REVIEW ON SEPTEMBER 30, 2005 BY TIM N NYUGEN ======

-24-

1 The driveway must meet County of Santa Cruz standards. Please provide the following information for the driveway: The structural sections, a centerline profile. and

Discretionary Comments - Continued

Project Planner: Joan Van Der Hoeven

Application No.: 05-0598

APN: 051 161 05

Date: November 15 2006

Time: 11:12:24

Page: 3

typical cross sections

2. The driveway needs to meet fire department requirements. Therefore, show on project plans how the driveway will meet access standards required by the General Plan Policy Description of turnarounds and turnouts required.

Note: Parking spaces should not be located within the approved fire-turnaround area

3. Clearly show on plans the limits of the driveway (how the driveway connects to College Drive). Show on plans if there is existing curb, gutter, and sidewalk

Dpw Road Engineering Miscellaneous Comments

REVIEW ON SEPTEMBER 30. 2005 BY TIM N NYUGEN REFERENCE NO COMMENT

CITY OF WATSONVII

"Opportunity through diversity; unity through cooperation"



ADMINISTRATION BUILDING 215 Union Street

Second Floor Las 831 761 07 io

September 2, 2005

MAYOR & City Cor Sen

215 Union Street 831,768,0008 Um Maxica R 831 768, 9010 CHY ATTORNEY

831 768 3030 CHA CLERK 53. 768 3040 PERSONNEL

Ms. Marie Sanchez 48 College Road Watsonville, CA 95076

Subject: Water Service for Accessory Dwelling Unit

Dear Ms. Sanchez:

CITY HALL OFFICES

250 Main Street

COMMUNITY DEVELOPMENT 8 VE. 768 3050 Fox 831,228 6173 PINANCE 831 768 4450 CHUSTES \$11.768 \$100

Fas 831 763,4066 PUBLIC WORKS & Fax X31,763,4065 Purchasing. 833 268 3461 Pax 831-763,40no REDGY ELOPMENT & HOUSING

8.41,708.3080 Fax 831.7634114

> ASSIGNS 100 Avention Way 331,768,3480 Faox 831-263,4058

TIRE 113 Second Street 831,768,32(n) Trax 831 763 4054

LIBRARY 310 Union Street 831,768,3400 Pack 831.763.4015 This letter is to inform you that under current City of Watsonville (City) policy, City water may be provided to serve an accessory dwelling unit at 48 College Road provided the following conditions are met:

- Complete and submit a water service application to the City of Watsonville. Pay applicable connection, construction, and groundwater impact fees.
- The accessory dwelling unit shall be deed restricted as affordable according to Santa Cruz County requirements.
- The accessory dwelling unit shall have a valid address assigned by the County of Santa Cruz.

This letter is not a guarantee of water availability. The provision of water service is determined by the City Council of the City of Watsonville.

Please contact me at (831) 768-3077 if you have any questions or concerns.

der, Assistant Engineer

Community Development Department

PARKS & COMMUNITY SURVICES

30 Maple Assault 831.768.5240 Jaix 831 763 300 x



COUNTY OF SANTA CRUZ

PLANNING DEPARTMENT

701 OCEAN STREET, 4TH FLOOR, SANTA CRUZ, CA 95060 (831) 454-2580 FAX. (831) 454-2131 TDD: (831) 454-2123 TOM BURNS. PLANNING DIRECTOR

October 3, 2005

Mane Sanchez 7765 De Carli Lane Salinas: CA 39307

Subject: GEOLOGIC HAZARDS ASSESSMENT

APN: 051-161-05

LOCATION: 48 College Road

PERMIT APPLICATION NUMBER: 05-0598

OWNER: John Sanchez Jr.

Dear Ms. Sanchez,

We have recently conducted a site inspection of the parcel referenced above where construct a new garage with a second unit above is proposed. This inspection was completed to assess the property for possible flood hazards due to its proximity to Corralitos Creek. The purpose of this letter is to briefly describe our site observations, outline permit conditions with respect to geologic, planning, issues and to complete the hazards assessment for this property.

SITE CONDITIONS

The subject parcel is located approximately 100 feet from Corralitos Creek. Published maps on file with the Planning Department indicate that the parcel is within this stream's federally-designated 100-year floodplain. The parcel lies within a residential neighborhood off College Avenue in Watsonville. Corralitos Creek borders the southwest side of this subdivision. The general topography of the site and surrounding area is flat and considered the floodplain of Corralitos Creek. A manmade levee is located on the south bank of the creek. This levee appeared to be at a higher elevation than the subject property, thus all flood waters would flow to the north side of the creek into the subject area.

CONCLUSIONS

Enclosed copies of the federal flood maps indicate the flood hazard boundaries in this area and the approximate parcel location (see Figures 1a and 1b). The flood hazard maps delineate the extent of flooding which is anticipated during a 100-year flood, an event with a one percent chance of occurring in any given year. Flooding to an approximate level of **64 feet** above mean sea level is anticipated to occur once every hundred years on the basis of this mapping. However, this does not preclude flooding from occumng due to events smaller in magnitude than the I 00-year flood or for the "I00-year flood" from occurring two years in a row. For your information, no historic flooding event: including the record events of 1955, 1982 and 1998 has resulted in 100-year flood levels for any of the streams monitored in Santa Cruz County.

Marie Sanchez October 3, 2005 page 2

The flood hazard maps for the County were recently revised by the federal government due to the County's participation in the National Flood Insurance Program. This program enables property owners to obtain insurance coverage for flood damage to residential and commercial structures and their contents. In return for making flood insurance available, the federal government requires that the County's land use regulations be consistent with federal standards for construction activities in areas where potential flood hazards are identified on the maps.

In addition to flooding hazards, this parcel is considered to have high liquefaction potential as shown on the Liquefaction Map by Dupre (attached). The actual extent of liquefaction must be determined by a geotechnical engineer. A geotechnical engineer must investigate the underlying soils, to determine an appropriate foundation design for the proposed development project.

PERMIT REQUIREMENTS

To comply with federal floodplain management requirements as well as section 16.10 of the County Code (Geologic Hazards Ordinance) and to receive approval for the proposed project with respect to geologic planning issues, the following conditions must be met:

- 1. A geotechnical report will be required to be submitted with the building permit application. This report shall address the potential for liquefaction to affect the proposed development during a seismic event.
- 2. No development activity may occur within the floodway
- 3. The lowest finished floor and elements that function as a pari of the structure such as a furnace or hot water heater must be elevated or the entire structure must be elevated or floodproofed above the level of flooding anticipated during the 100-year flood event. At this site elevation or floodproofing to an elevation of at least 65 feet above mean sea level must occur
- 4. The following items must be completed to meet elevation requirements for non-habitable (commercial) structures:
 - a. The building plans must indicate the elevation of the lowest finished floor relative to mean sea level and native grade prior to issuance of a development permit; and
 - b. Compliance with the elevation requirement must be certified in writing on an Elevation Certificate by a registered professional engineer, architect or surveyor prior to the final inspection of the structure.

Marie Sanchez October 3, 2005 page 3

- 4. For all new construction and substantial improvements, the fully enclosed areas below the lowest floor that are subject to flooding shall be designed to automatically equalize hydrostatic floodforces on exterior walls by allowing for the entry and exit of floodwaters. Designs for meeting this requirement must either be certified by a registered professional engineer or architect; or meet or exceed the following minimum criteria:
 - a. EITHER a minimum of two openings having a total net area of not less than one square inch for every square foot of enclosed area subject to flooding shall be provided. The bottom of all openings shall be no higher than one foot above grade. The openings may be equipped with screens, louvers, valves or other coverings or devices, provided that they permit the automatic entry and exit of floodwaters; OR
 - **b.** Be certified to comply with a local floodproofing standard approved by the Federal Insurance Administration (see below for floodproofing option).
- 6. Non-residential structures shall be floodproofed if elevation above the 100 year flood plain is <u>not</u> feasible. Floodproofed structures shall meet the following criteria:
 - a. The structure and elements that function as apart of the structure such as a furnace or hot water heater must be floodproofed so that below the level indicated above, ihe structure is watertight with walls substantially impermeable in the passage of water.
 - b. The structure must be capable of resisting hydrostatic and hydrodynamic loads and effects of buoyancy; and
 - c. The building plans must indicate the specific floodproofing measures which have been designed for the structure and the elevation relative to mean sea level and native grade to which these floodproofing measures will be constructed before the building permit can be approved by the Environmental and Technical Review Section of the Planning Department. The plans must be certified by a registered professional architect or engineer.
- 7. After the building plans are approved, an Elevation/Floodproofing Certificate will be mailed to the property owner. A state-registered engineer or licensed architect must complete this certificate by indicating the elevation to which floodproofing was achieved before a final building inspection of the structure can occur.
- 8. New septic systems and leachfields shall not be located within the 100 year floodplain. No expansion of existing septic systems or leachfields shall be allowed within the 100 year floodplain.
- 9. The placement of fill shall be allowed only when necessary. The amount allowed will not exceed 50 cubic yards and only as part of a permitted development and only if it can be

Marie Sanchez October 3, 2005 page 4

demonstrated through environmental review that the fill will not have cumulative adverse impacts.

10. The enclosed Declaration form acknowledging a possible flood hazard to the parcel must be completed prior to issuance of a building permit.

Please note, it is important to know if your project cannot meet these minimum federal requirements, **or** if the project has already been constructed and an "as built" permit has or will be applied for to correct a violation, a permit application may not be able to be approved.

If you have any questions concerning the assessment of this property for flood hazards of the permit conditions described above, please call me at **454-3** 162. Questions regarding insurance coverage under the National Flood Insurance Program should be directed to an insurance agent.

Sincerely

Jessica deGrassi Resource Planner

Environmental Planning

JOE HANNA

Lounty Geologist

CEG #1313

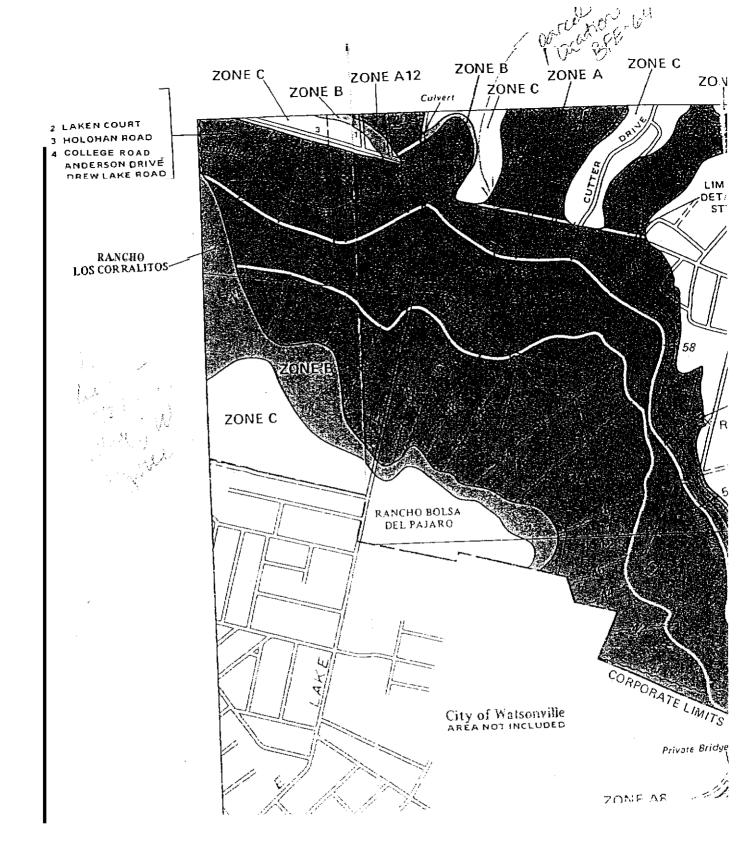
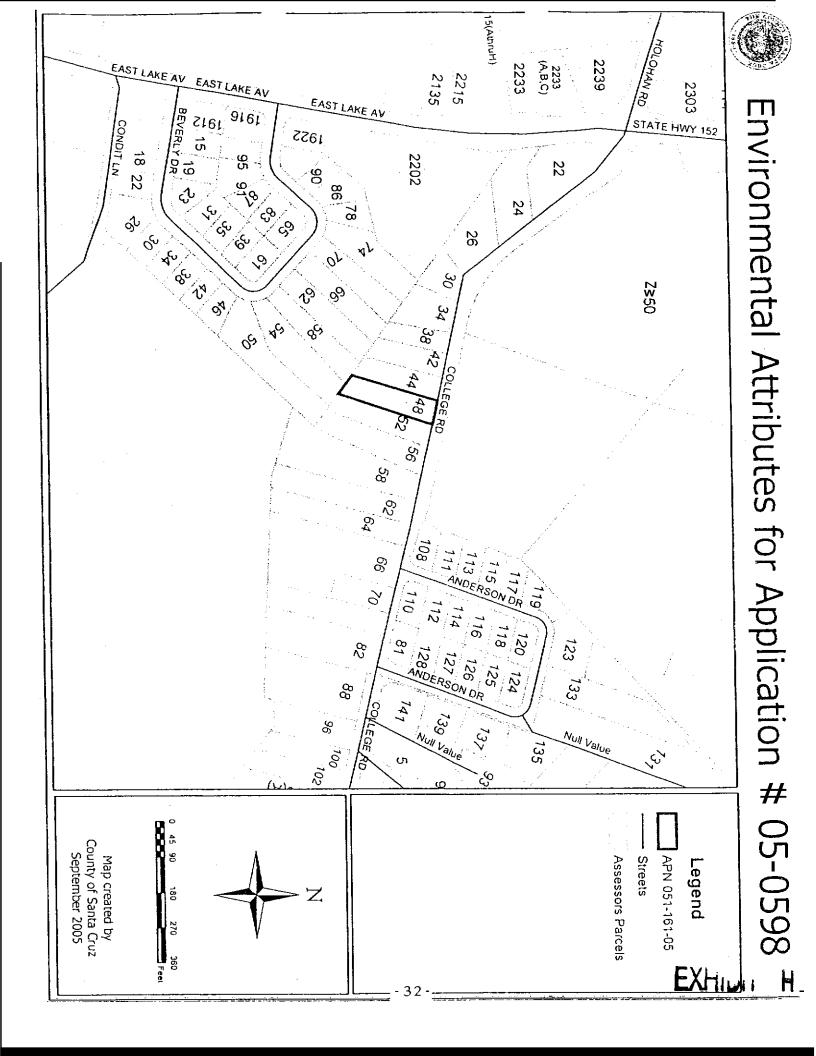
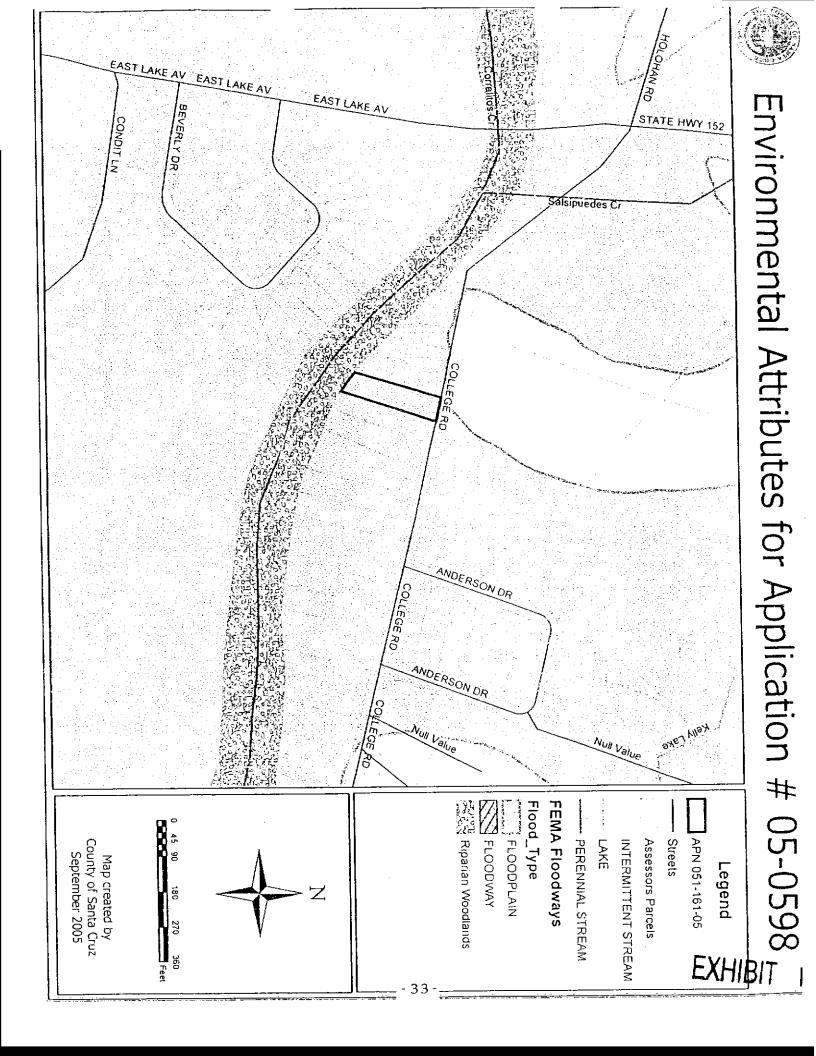
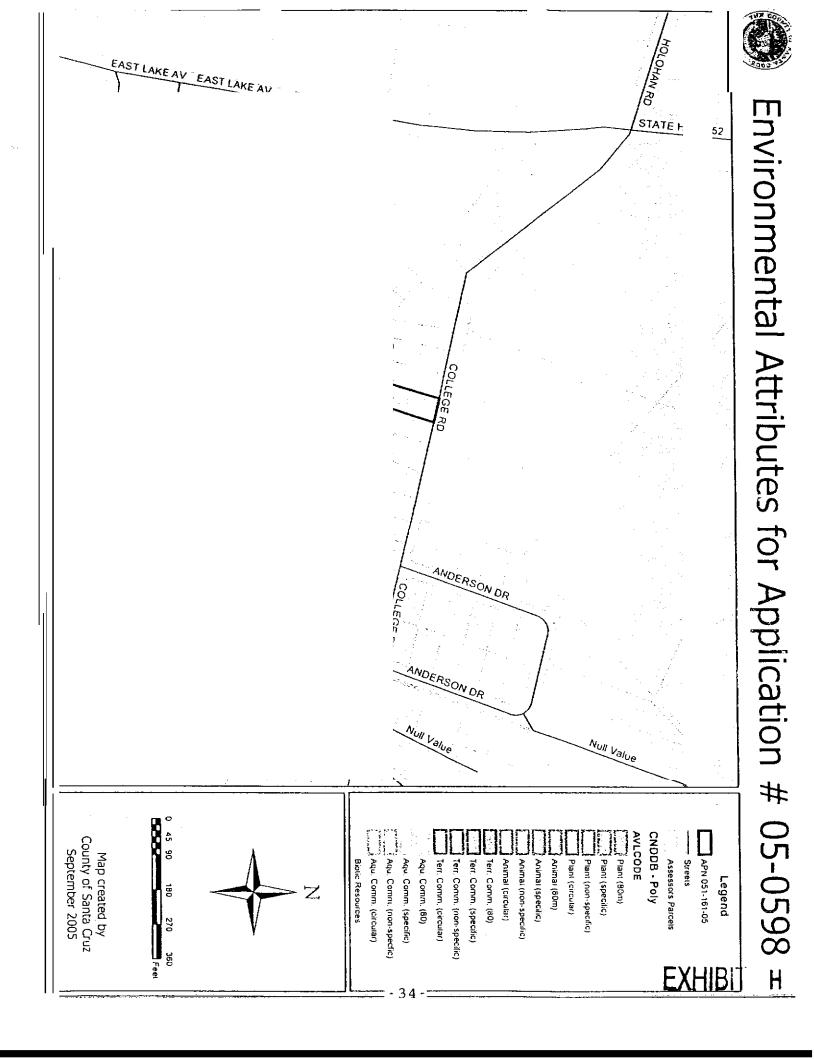


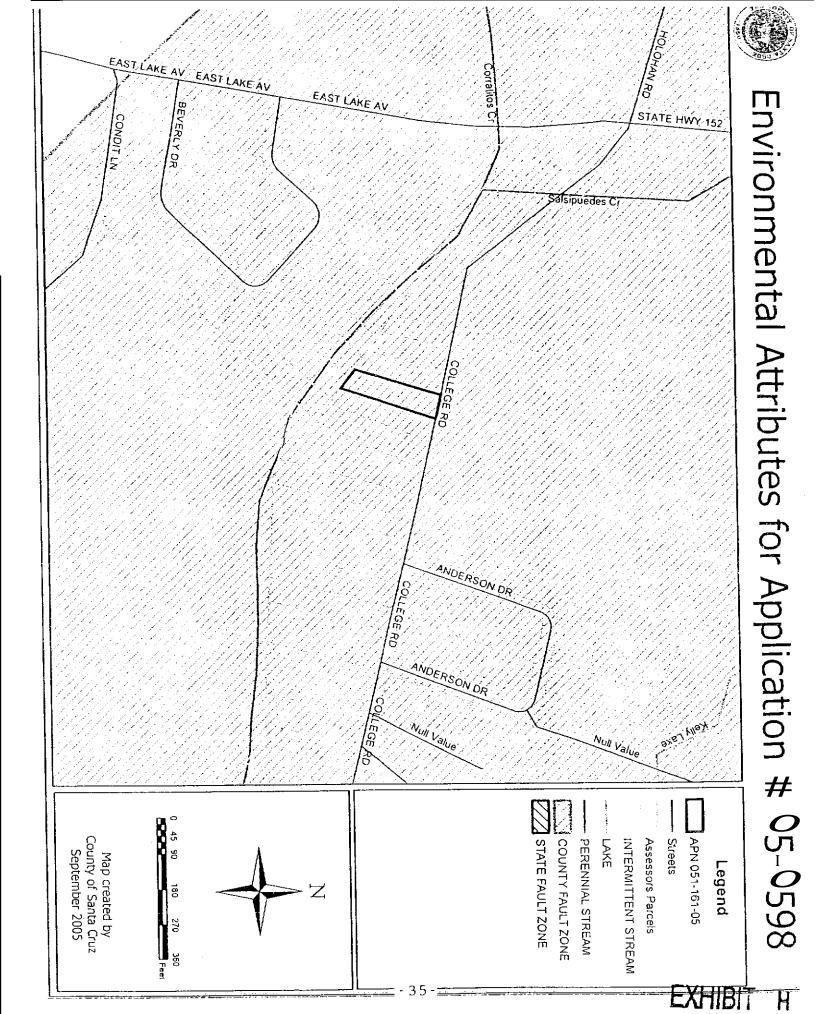
EXHIBIT H

FEMA
Flood Insurance Rate Map
Santa Cruz County, CA
community-panel no.060353-04£5











COUNTY OF SANTA CRUZ

PLANNING DEPARTMENT

701 OCEAN STREET, 4TH FLOOR, SANTA CRUZ, CA 95060 (831)454-2580 FAX: (831)454-2131 Too: (831)454-2123 TOM BURNS, PLANNING DIRECTOR

July 19, 2006

Marie Sanchez 7765 De Carli Lane Salinas, **CA**, 93907

Subject: Review of Geotechnical Investigation by Haro, Kasunich and Associates

Dated June 28,2006; Project #: SC9086 APN 051-161-05, Application #: 05-0598

Dear Applicant

The purpose of this letter is to inform you that the Planning Department has not accepted the subject report for Ihe following reasons

- 1. The soils engineer must comment on the potential for lateral spread lo occur onsite and the potential effects on the structure.
- 2. The soils engineer (or ideally an Engineering Geologist) should determine historic groundwater levels to be used in the liquefaction analysis and provide a geologic cross section of the underlying soils.

Please call the undersigned at (831) 454-3168 if we can be of any further assistance,

15

Kent Edler Civil Engineer

Cc: Joan Van Der Hoeven, Project Planner

Bob Loveland, Environmental Planning

Haro, Kasunich and Associales

John Sanchez, Owner



COUNTY OF SANTA CRUZ

PLANNING DEPARTMENT

701 OCEAN STREET, 4TH FLOOR, SANTA CRUZ, CA 95060 (831) 454 2580 FAX (831) 454-2131 TDD (831) 454-2123 TOM BURNS, PLANNING DIRECTOR

October 3.2006

Marie Sanchez 7765 De Carli Lane Salinas, CA. 93907

Subject: Review of Geotechnical Investigation by Haro, Kasunich 8 Associates

Dated June 28,2006; Project #: SC9086

With Geotechnical Response Dated September 7,2006

APN 051-161-05, Application #: 05-0598

Dear Applicant:

The purpose of this letter is to inform you that the Planning Department has accepted the subject report and the following items shall be required:

- 1. All construction shall comply with the recommendations d the report
- 2. Final plans shall reference the report and include a statement that the project shall conform to the report's recommendations.
- 3. Prior to building permit issuance a plan review *letter* shall be submitted to Environmental Planning. The author of the report shall write the *plan* review *letter*. The letter shall state that the project plans conform to the report's recommendations.

After building permit issuance the soils engineer *must* remain involved with the *project* during construction. Please review the Notice to Permits Holders (attached).

Our acceptance of the report is limited to its technical content. Other project issues such as zoning, fire safety, septic or sewer approval, etc. may require resolution by other agencies.

Please submit two copies of the report at the time of building permit application

Please call the undersigned at (831) 454-3168 if we can be d any further assistance

Sincerely/

Kent Edler Civil Engineer

Cc: Joan Van Der Hoeven, Project Planner

Bob Loveland, Environmental Planning

John Sanchez, Owner

Haro. Kasunich 8 Associates

Elivingo 1.		51-161-5
Y. W. BLAIR	3471	VALUATION
Location Local, Watsonville		addn to dining room and 1,200. kitchen
	CONTRA	
	PLUMBING AND GAS	ELECTRIC
52101	ш Э 4 2	NAME
NAME ODdvke Const. Co		Malus MINNER DATE
PERMIT NUMBER DATE 11-22-61	PERMIT NUMBER DATE	107-11-61 2016
	Ō	
	Q.V.	
FOUNDATION	NOUGH.	9×12-6-61297
FRAME	VENT	D \$ -1 4-62 H \$ A
STUCCO WIRE	TOIN	PIXTURES, ETC. H & D
ГАТН	GAS . ROUGH	
FLUES	GAS . P.T.	
FINISH COMPLETE	DAG. TINISH	SERVICE CLEARED H & S. S.
9		3

Front OF Huse N

EXHIBIT